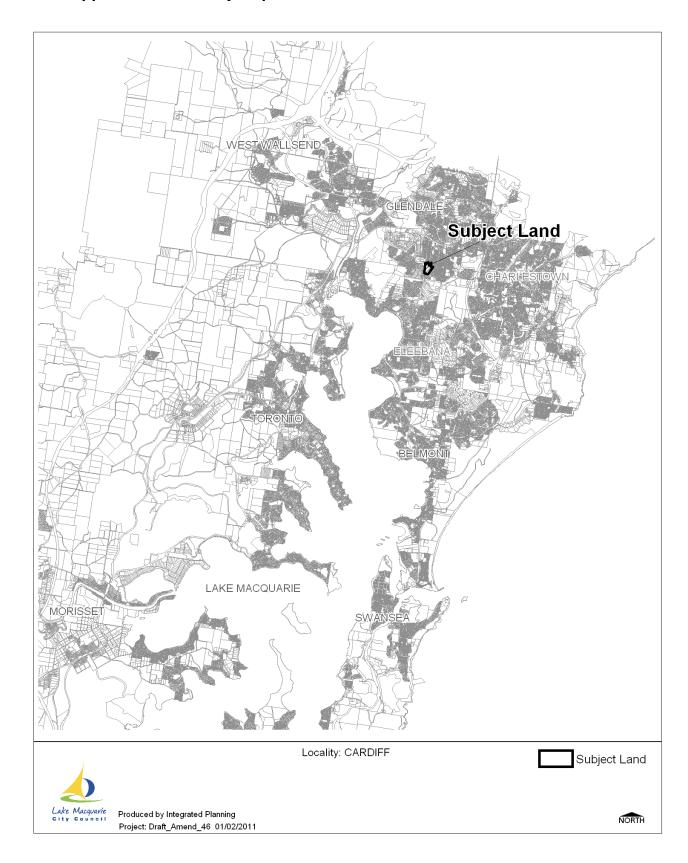
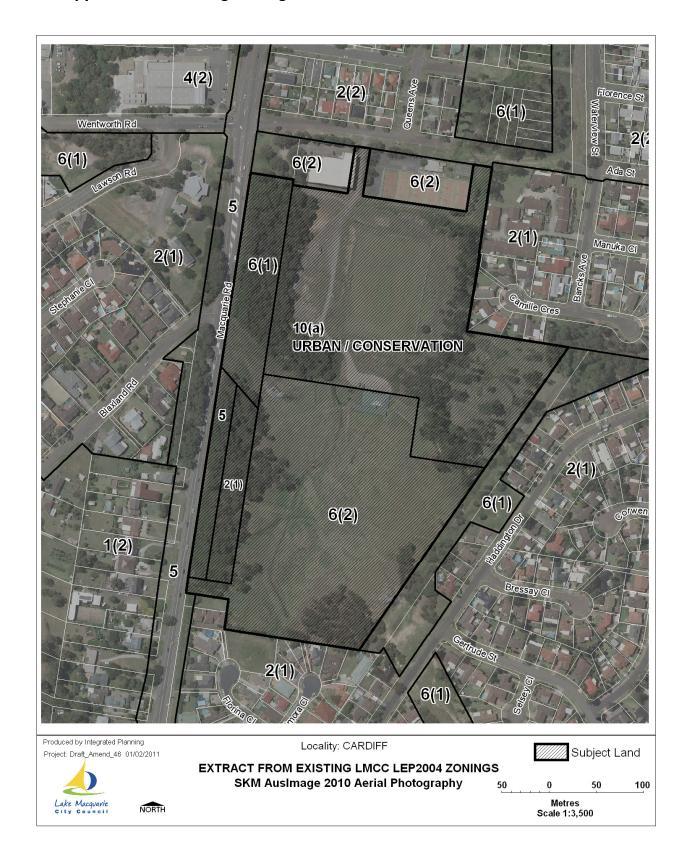
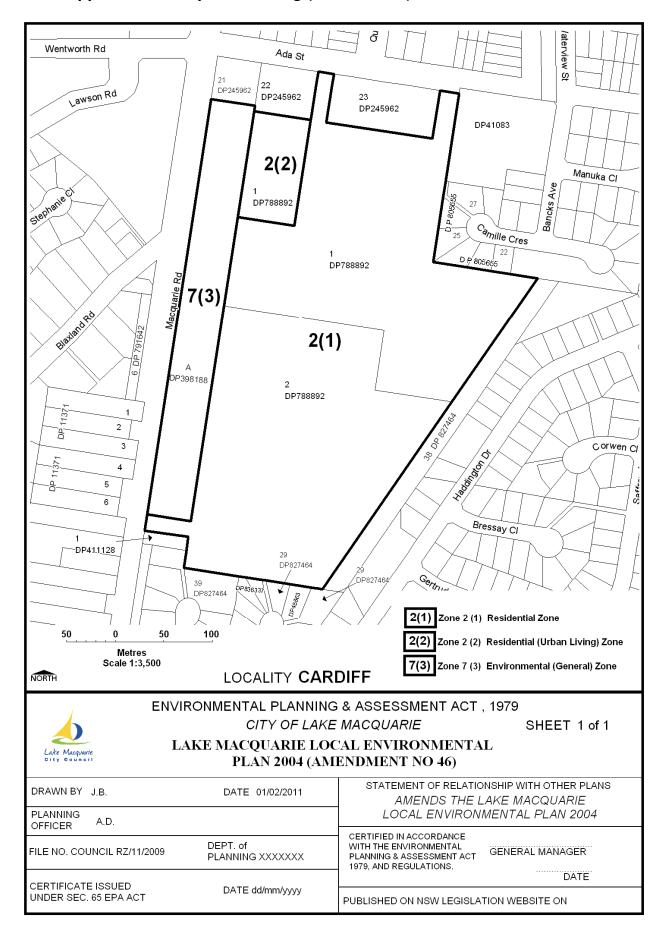
## Appendix 1 – Locality Map



## **Appendix 2 – Existing Zoning**



## **Appendix 3 – Proposed Zoning (LMLEP 2004)**



## Appendix 4 – Proposed Zoning (Draft LMLEP 2011)

